

## Disputed China-Russia border on Bolchoï Oussouriisk island

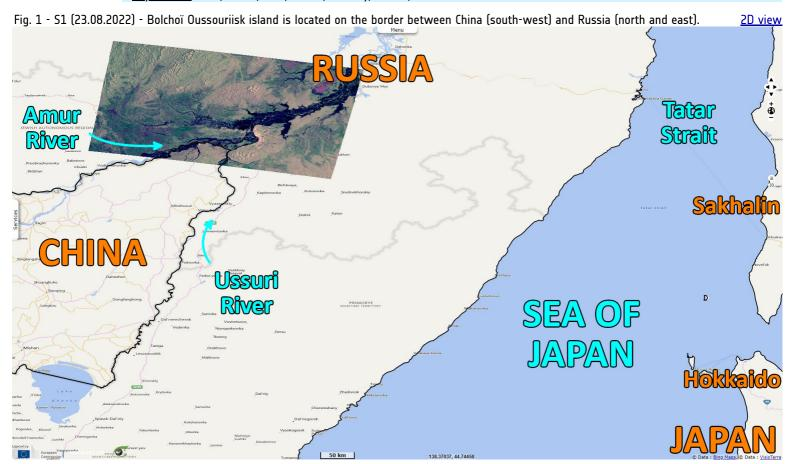
**Sentinel-1 CSAR IW** acquired on **23 November 2017** at 21:12:04 UTC **Sentinel-1 CSAR IW** acquired on **10 May 2018** at 21:12:03 UTC

...

Sentinel-2 MSI acquired on 15 November 2022 at 02:09:39 UTC Sentinel-2 MSI acquired on 03 September 2023 at 01:57:01 UTC

Author(s): Sentinel Vision team, VisioTerra, France - svp@visioterra.fr

Keyword(s): Land, island, river, border, security, Russia, China



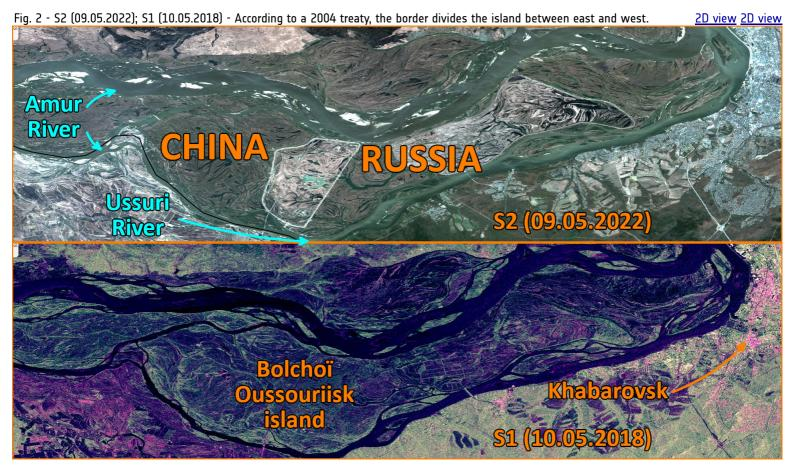




Fig. 3 - S2 (03.09.2023); S1 (23.08.2022) - According to the latest official map released by China, it considers the island wholly Chinese. 2D view view





Most of these border disputes are not new and had already been dealt with in the past:

- SED-680 Disputed China-Russia border on 4000m high skirmishes at the Chinese-Indian 'border'
- SED-844 Uninhabited islets of discord in Senkaku Islands, Japan
- EVT-1095 Artificial islands in the South China Sea
- SED-1124 Spotlight on Taiwan

The views expressed herein can in no way be taken to reflect the official opinion of the European Space Agency or the European Union.

Contains modified Copernicus Sentinel data 2023, processed by Visio Terra.

More on European Commission space:		y	You Tube				
More on ESA:	<b>**</b>	<b>y</b>	You Tube	S-1 website	S-2 website	S-3 website	
More on Copernicus program:	<b>**</b>	7	You Tube	Scihub portal	Cophub portal	<u>Inthub portal</u>	<u>Colhub portal</u>
More on VisioTerra:	<b>**</b>	<b>y</b>	You Tube	Sentinel Vision Portal	Envisat+ERS portal	Swarm+GOCE portal	<u>CryoSat portal</u>



