

**Sentinel Vision** 

## Cambodia kicks off oil production

Sentinel-1 CSAR IW acquired on 08 December 2020 from 11:27:33 to 11:27:58 UTC Sentinel-2 MSI acquired on 09 December 2020 at 03:31:29 UTC

Sentinel-1 CSAR IW acquired on 20 December 2020 from 11:27:33 to 11:27:58 UTC Sentinel-1 CSAR IW acquired on 01 January 2021 from 11:27:32 to 11:27:57 UTC

Author(s): Sentinel Vision team, VisioTerra, France - svp@visioterra.fr

Keyword(s): Infrastructure, non-renewable energy, greenhouse gas, climate change, global warming, offshore, Cambodia

Fig. 1 - S1 (03.12.2020 - 01.01.2021) - Multiple dates show fixed structures in the sea, such as oil platforms in the Thai EEZ.

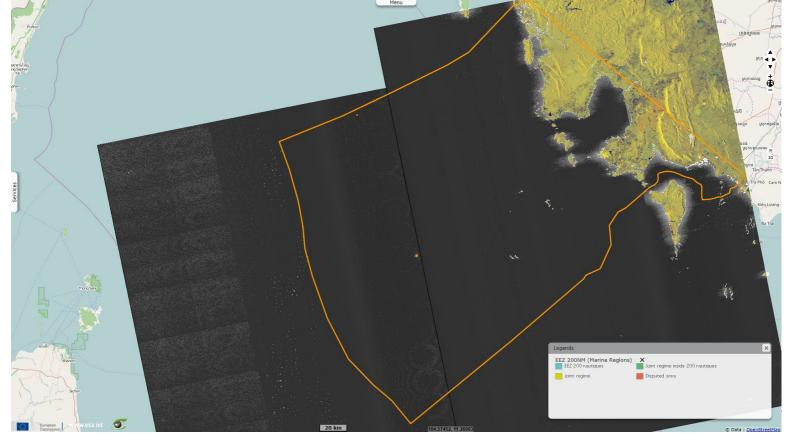



Fig. 2 - S1 (20.12.2020) - Oil has been looked for for fifteen years in Cambodia waters.

2D view

2D view




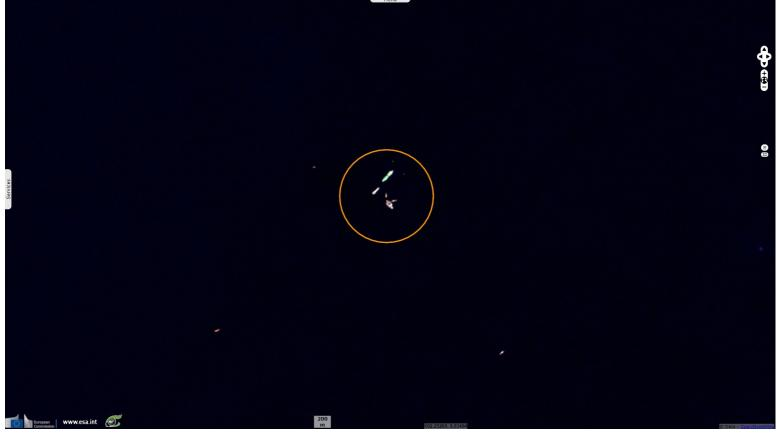


Fig. 4 - S2 (09.12.2020) - The wells are located 160 kilometers off the port of Sihanoukville, in shallow waters of the Gulf of Thailand.



The views expressed herein can in no way be taken to reflect the official opinion of the European Space Agency or the European Union. Contains modified Copernicus Sentinel data 2021, processed by VisioTerra.

More on European Commission space:		y	You Tube				
More on ESA:		7	You Tube	<u>S-1 website</u>	<u>S-2 website</u>	<u>S-3 website</u>	
More on Copernicus program:		7	You Tube	<u>Scihub portal</u>	<u>Cophub portal</u>	Inthub portal	<u>Colhub portal</u>
More on VisioTerra:	€	7	You Tube	Sentinel Vision Portal	Envisat+ERS portal	<u>Swarm+GOCE_portal</u>	<u>CryoSat portal</u>
	-						



Funded by the EU and ESA

SED-796-SentinelVision

