Sentinel Vision SED-869 17 May 2021





Author(s): Sentinel Vision team, VisioTerra, France - svp@visioterra.fr

Keyword(s): Fishing, natural ressource, water colour, shipping routes, biodiversity, Benin, Togo, Nigeria

2D Layerstack

Fig. 1 - S1 (18 & 25.01.2021) - Most ships visible here are tankers or container ships located next to the major port of Benin, Togo & Nigeria. 2D view

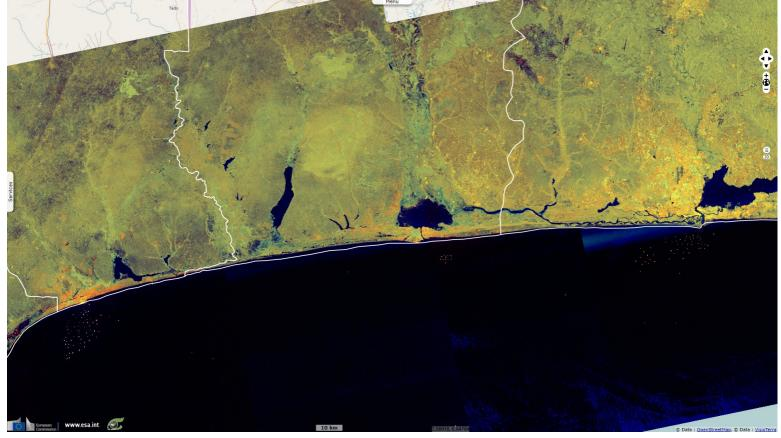


Fig. 2 - S2 (18.01.2021) - Focus on the area next to the port of Lome, the capital of Togo.

3D view



Fig. 3 - S1 (18.01.2021) - Scale comparison of smaller and bigger ships far outside the trade routes but within the territorial waters.





Fig. 4 - S2 (18.01.2021) - The yellow rectangles located small ships visible with Sentinel-2, orange with Sentinel-1 eight hours later, probably local fishermen.



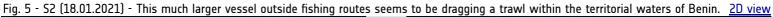




Fig. 6 - S1 (18.01.2021) - Close to 200 m long, it is still visible on this radar image with its a tall metallic structure, it is likely a foreign trawler fishing illegally.



The views expressed herein can in no way be taken to reflect the official opinion of the European Space Agency or the European Union. Contains modified Copernicus Sentinel data 2021, processed by VisioTerra.

More on European Commission space:	€	y	You Tube				
More on ESA:	€	7	You Tube	<u>S-1 website</u>	<u>S-2 website</u>	<u>S-3 website</u>	
More on Copernicus program:	€	7	You Tube	<u>Scihub portal</u>	<u>Cophub portal</u>	<u>Inthub portal</u>	<u>Colhub portal</u>
More on VisioTerra:	€	7	You Tube	Sentinel Vision Portal	Envisat+ERS portal	<u>Swarm+GOCE portal</u>	<u>CryoSat portal</u>
			Fun	ded by the EU and ESA	he EU and ESA SED-869-SentinelVision		powered by



