Sentinel Vision SED-810 03 February 2021

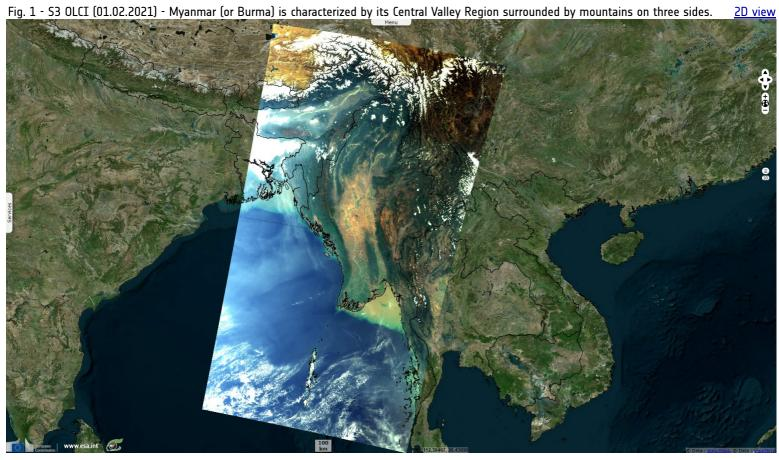


Military coup after a decade of democracy in Myanmar

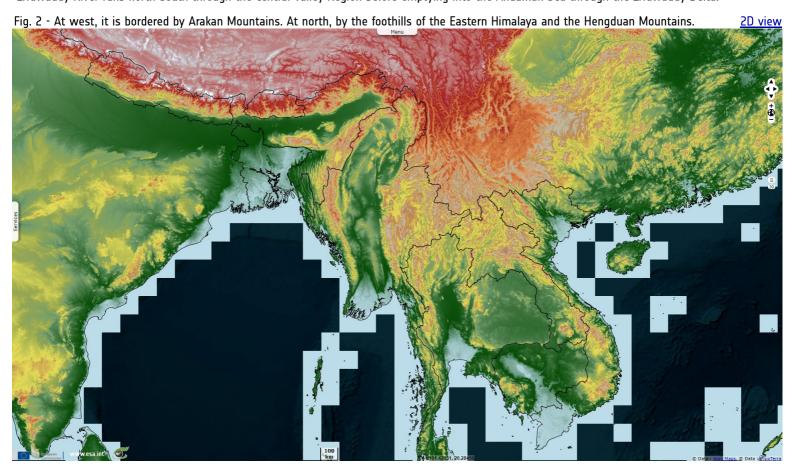
Sentinel-3 OLCI FR acquired on 01 February 2021 at 03:38:56 UTC Sentinel-3 SLSTR RBT acquired on 01 February 2021 at 03:38:56 UTC Sentinel-3 OLCI FR acquired on 01 February 2021 at 03:41:56 UTC Sentinel-3 SLSTR RBT acquired on 01 February 2021 at 03:41:56 UTC

<u>Author(s):</u> Sentinel Vision team, VisioTerra, France - <u>svp@visioterra.fr</u>

Keyword(s): Land, river, delta, mountain range, Myanmar, Burma

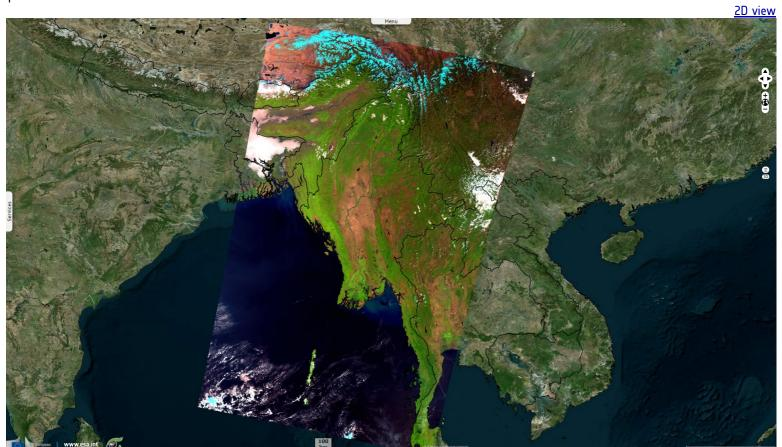


Irrawaddy River runs north-south through the Central Valley Region before emptying into the Andaman Sea through the Irrawaddy Delta.



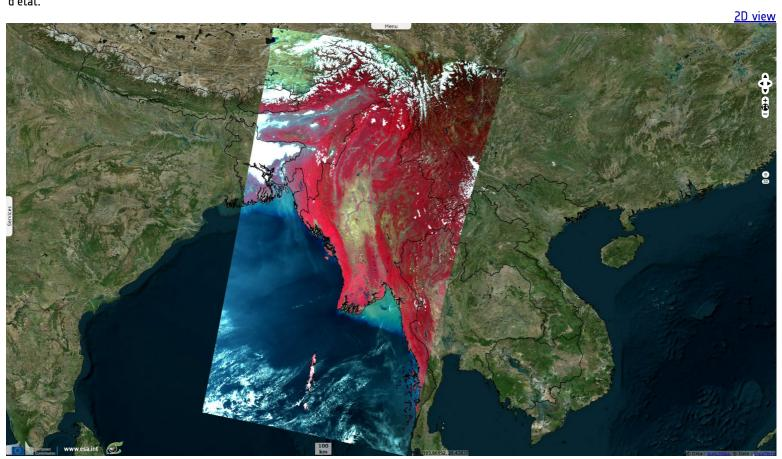
At east, it is limited by Shan Hills, continued by the Tenasserim Hills along the Kra Isthmus.

Fig. 3 - S3 SLSTR (01.02.2021) - A junta ruled Myanmar from 1962 to 2012. Even after, 25% of the parliament seats are still reserved to military personnel.



The National League for Democracy led by Aung San Suu Kyi has won landslide victories in each election since. In 2020, it has won 82% of the elected seats.

Fig. 4 - S3 OLCI (01.02.2021) - On 01.02.2021 Myanmar Armed Forces declared the results of the election to be illegitimate and launched a coup d'état.



The views expressed herein can in no way be taken to reflect the official opinion of the European Space Agency or the European Union.

Contains modified Copernicus Sentinel data 2021, processed by VisioTerra.

More on European Commission space:		7	You Tube				
More on ESA:	•	y	You Tube	S-1 website	S-2 website	S-3 website	
More on Copernicus program:		¥	You Tube	Scihub portal	Cophub portal	<u>Inthub portal</u>	Colhub portal
More on VisioTerra:		¥	You Tube	Sentinel Vision Portal	Envisat+ERS portal	Swarm+GOCE_portal	<u>CryoSat portal</u>







Funded by the EU and ESA

SED-810-SentinelVision

powered by