Sentinel Vision SED-886 16 June 2021



Storm Koguma destroys 200 km² of cropland, Vietnam

Sentinel-3 SLSTR RBT acquired on 11 June 2021 at 02:30:57 UTC Sentinel-3 SLSTR RBT acquired on 11 June 2021 at 14:37:26 UTC Sentinel-3 SLSTR RBT acquired on 12 June 2021 at 14:50:40 UTC Sentinel-1 CSAR IW acquired on 12 June 2021 from 22:51:02 to 22:51:52 UTC Sentinel-1 CSAR IW acquired on 15 June 2021 from 11:05:57 to 11:06:22 UTC

Author(s): Sentinel Vision team, VisioTerra, France - svp@visioterra.fr

Keyword(s): Tropical storm, precipitations, flooding, natural disaster, agriculture, Gulf of Tonkin, Vietnam

Fig. 1 - S3 SLSTR (11.06.2021) - The monsoon depression Koguma moved northwest over the warm waters of the Gulf of Tonkin.




Fig. 2 - S3 SLSTR (11.06.2021) - It made landfall in northern Vietnam over Thanh Hóa, rapidly weakening afterward.

<u>3D view</u>

3D view




Fig. 3 - S3 SLSTR (12.06.2021) - The storm weakened into a tropical depression as it move inland, dumping as much as 30 cm of rain.

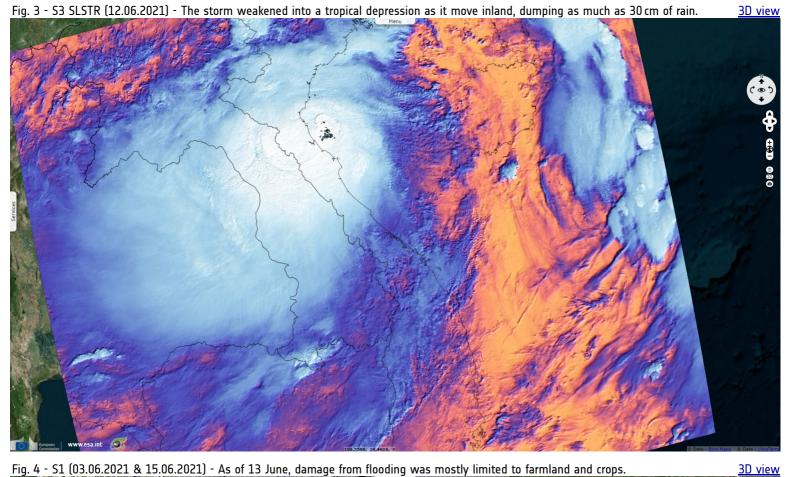


Fig. 4 - S1 (03.06.2021 & 15.06.2021) - As of 13 June, damage from flooding was mostly limited to farmland and crops.

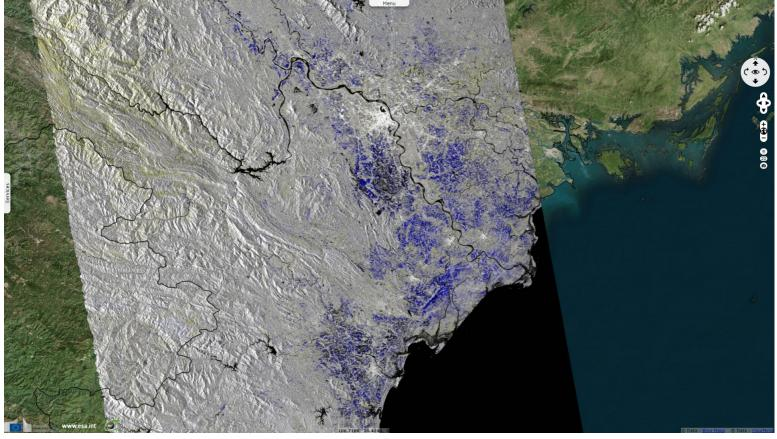



Fig. 5 - S1 (31.05.2021 & 12.06.2021) - Vietnam Disaster Management Authority said a total of 19733 hectares of farmland was flooded. <u>3D view</u>



The views expressed herein can in no way be taken to reflect the official opinion of the European Space Agency or the European Union. Contains modified Copernicus Sentinel data 2021, processed by VisioTerra.

More on European Commission space:		y	You Tube				
More on ESA:	₿	7	You Tube	<u>S-1 website</u>	<u>S-2 website</u>	<u>S-3 website</u>	
More on Copernicus program:	₿	7	You Tube	<u>Scihub portal</u>	<u>Cophub portal</u>	<u>Inthub portal</u>	<u>Colhub portal</u>
More on VisioTerra:	₿	7	You Tube	Sentinel Vision Portal	Envisat+ERS portal	Swarm+GOCE portal	<u>CryoSat portal</u>
			Fun	ded by the EU and ESA	SED-886-SentinelVision		powered by