Sentinel Vision SED-898 07 July 2021


A wildfire scorches 55 km² of vegetated land in Cyprus

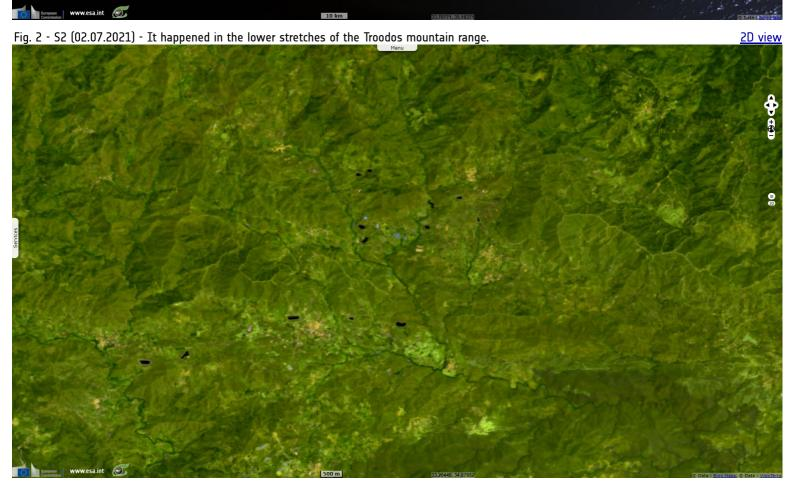
Sentinel-1 CSAR IW acquired on 23 June 2021 at 15:49:17 UTC

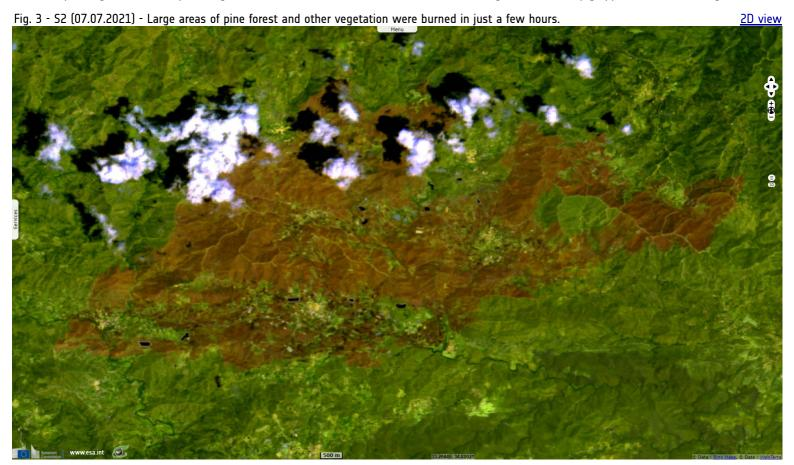
Sentinel-3 OLCI FR acquired on 05 July 2021 at 08:07:05 UTC Sentinel-1 CSAR IW acquired on 06 July 2021 at 03:50:57 UTC Sentinel-2 MSI acquired on 07 July 2021 at 08:26:09 UTC

<u>Author(s):</u> Sentinel Vision team, VisioTerra, France - <u>svp@visioterra.fr</u>

Keyword(s): Emergency, wildfire, forest, agriculture, Cyprus



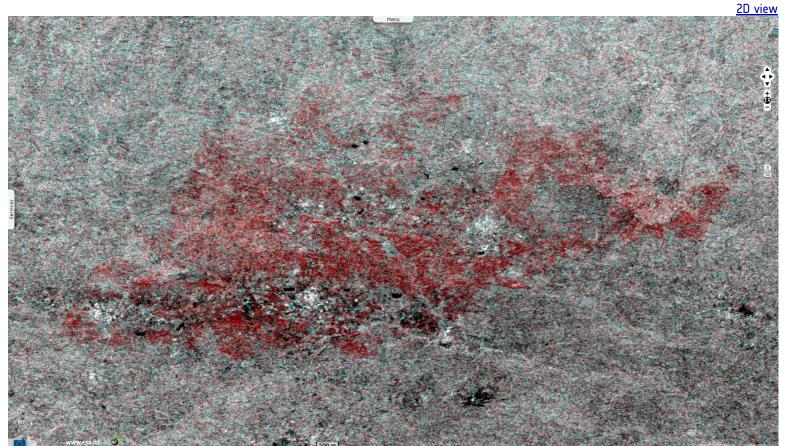




The blaze killed four Egyptian labourers, destroyed 50 homes, damaged farms and power lines, and forced the evacuation of 10 villages.

Fig. 4 - S2 (02 & 07.07.2021) - It was the worst to hit the island in decades, it scorched more than 55 square kilometres, visible in red here, 2D view.

Fig. 5 - S1 (23 & 24.06.2021, 05 & 06.07.2021) - Over 600 people contained the blaze early Monday 05 after water bombing by Greek & Israeli aircraft.



The views expressed herein can in no way be taken to reflect the official opinion of the European Space Agency or the European Union.

Contains modified Copernicus Sentinel data 2021, processed by VisioTerra.

More on European Commission space:	***	7	You Tube				
More on ESA:		7	You Tube	S-1 website	S-2 website	S-3 website	
More on Copernicus program:		7	You Tube	<u>Scihub portal</u>	Cophub portal	<u>Inthub portal</u>	<u>Colhub portal</u>
More on VisioTerra:		7	You Tube	Sentinel Vision Portal	Envisat+ERS portal	Swarm+GOCE portal	CryoSat portal





Funded by the EU and ESA

SED-898-SentinelVision

powered by VisioTe